

Public Transport in Switzerland.

Key figures*



28,550 km

length of the public transportation network.



people transported 6.6 Million every day (Swiss population: 8.6 millions).



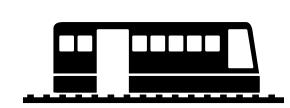
62,300

people employed by public transportation companies*.



89.5%

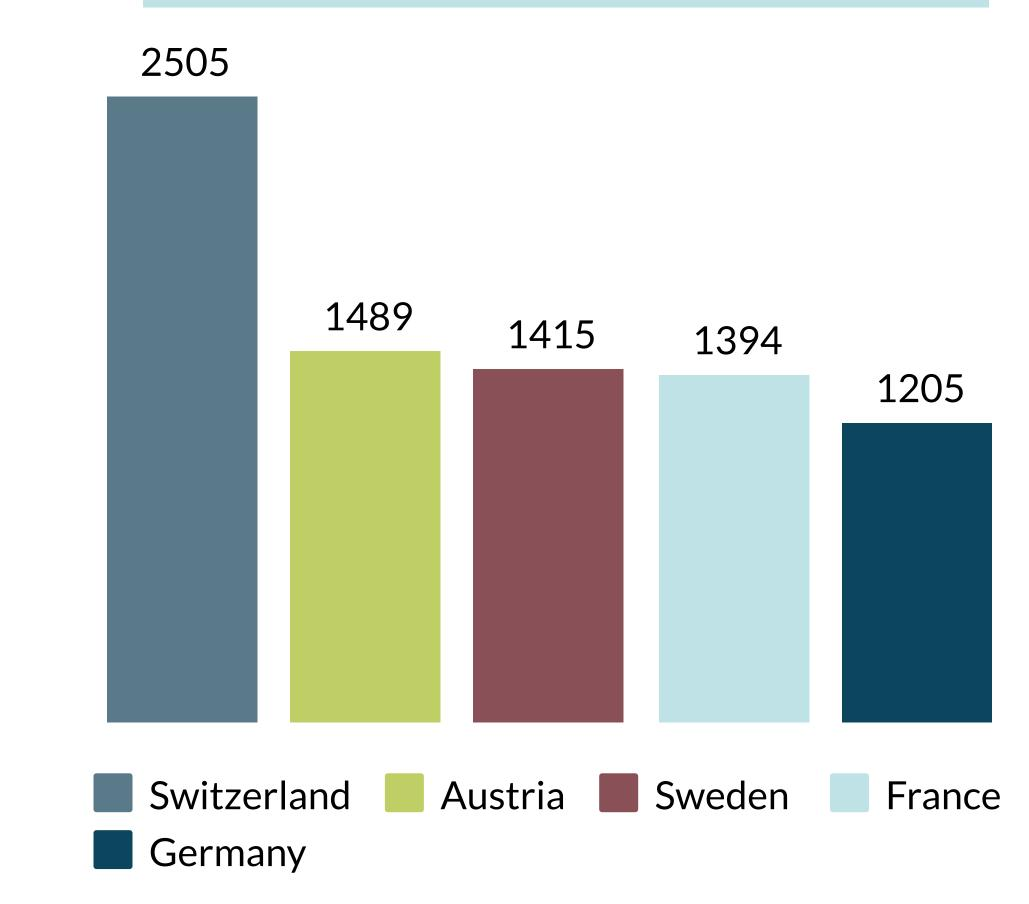
of all rail passengers on the Swiss Federal Railways network reached their connecting train or destination on time or less than three minutes late in 2020.



31.7%

almost one third of all tourists visiting Switzerland travel exclusively by train**.

Number of rail kilometers travelled per resident per year*



Sources: * Swiss Public Transport Union, 2018/21, Litra 2018/19 / Direct and indirect jobs ** Tourism Monitor Switzerland 2017

A few records



250

Mio.

28%

57 km world's longest railway tunnel: Gotthard base tunnel.

on its 10th anniversary

Lausanne, had already

Europe's steepest bus

Kiental-Griesalp with a

maximum incline of

route (PostBus):

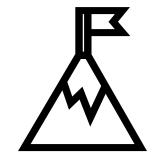
(2018), Switzerland's

sole fully automated

transported 250 Mio.

passengers.

tram line, the M2 in



alt.

3,454 m. Europe's highest train station: Jungfraujoch - Top of Europe



150 years Europe's oldest mountain railway: Vitznau-Rigi Train (built in 1871).



110%

Europe's steepest funicular with a maximum incline of 110%: Stoos.




1st

cable car with an open deck: Cabrio Bahn Stanserhorn (inaugurated in 2012).

About sustainability*



A train ride produces 27 times less CO2 than a comparable car drive.



The Raethian Railways operates 100% with hydroelectricity.



Railway traffic only contributes to 0.2% 0.2% of the total of traffic CO2 emissions.

Sources: * Swiss Public Transport Union, 2018/21, Litra 2018/19

Tourists who most frequently travel by train in Switzerland*

28%.

- Korea (74.9%)
- Greater China (71.9%)
- Japan (68.2%)
- Southeast Asia (66.3%)
- India (63.4%)
- USA (62.1%)
- Canada (60.4%)
- Australia / NZ (57.6%)
- United Kingdom (54.3%)
- 10. Brazil (53.9%)
- * According to their country of origin. Source: Tourism Monitor Switzerland 2017.

The premium panoramic trains

Bernina Express

Glacier Express

GoldenPass Panoramic

Gotthard Panorama Express

Luzern-Interlaken Express


Did you know?



250 transport companies are partners of the **Swiss Travel** Pass



In Switzerland, 360 meter is the average walking distance to the next public transport station/stop.



The conception phase of the Swiss Railways' timetable begins 20 years before its implementation.